

2023 - SCH 10 day Under the Namibian Sun (Schedule Fri departure)

Otjiwarongo - Okahandja - Onguma Game Reserve - Etosha South - Etosha East - Etosha National Park - Palmwag -Twyfelfontein - Swakopmund - Sesriem - Sossusvlei - Central Namibia 10 Days / 9 Nights

Group Size: Minimum 1 guest Maximum 14 guests Reference: 2023 SCH 10 day UNDER NAM SUN



Click here to view your Digital Itinerary

Introduction

Visit Mount Etjo before taking a journey through the world famous Etosha National Park — a game viewing delight. Experience the communal conservancy areas of Damaraland before arriving at the Skeleton Coast and town of Swakopmund which nestles between the Namib Desert and Atlantic Ocean. This tour ends with two nights in the Namib Naukluft Park with a visit to the sand sea at Sossusvlei.

Departs: from Windhoek selected Friday mornings.

Ends: in Windhoek on a Sunday evening.

Departure dates: **2023**

Jan	Feb	March	April	May	June	July	Aug	Sept	Oct	Nov	Dec
06	03	03	14	12	09	07	04	01	13	10	80
20	17	17	28	26	23	21	18	15	27	24	22
	31							29			

Can this tour be combined with others: no, this tour does not link to any of our other schedule products.

Start	Accommodation	Destination	Basis	Room Type	Duration
Day 1	Mount Etjo Safari Campsites	Otjiwarongo	L&D	1x Campsite	1 Night
Day 2	Onguma Tamboti Campsite	Onguma Game Reserve	FB	1x Campsite	1 Night
Day 3	Etosha Village Campsite	Etosha South	FB	1x Group Campsite	1 Night
Day 4	Hoada Campsite	Palmwag	FB	1x Campsite	1 Night
Day 5	Madisa Campsite	Twyfelfontein	FB	1x Campsite	1 Night
Day 6	Prost Hotel Swakopmund	Swakopmund	B,B&L	1x Twin room	1 Night
Day 7	Prost Hotel Swakopmund	Swakopmund	B&B	1x Twin room	1 Night
Day 8	Sesriem Oshana Campsite	Sesriem	FB	1x Campsite	2 Nights

Key

B&B: Bed and Breakfast

B,B&L: Bed, Breakfast and Lunch

L&D: Lunch and Dinner

FB: Full Board - Dinner, Bed, Breakfast and Lunch

Price

Rates are valid: 01 January - 31 December 2023

NAD31 600.00

Pricing is per person sharing – as tours tend to run full, we have limited packing space on the vehicles, tents are bulky items and as such we do require people of same gender to share.

Single tents may be supplied for those with valid health reasons, no single supplement payable.

Included

- Professional guide
- Camp assistant as of 7 people
- All transport whilst on tour
- Meals as specified
- Camping equipment (does not include sleeping bag / pillow / stretcher)
- National Park entrance fees
- Campsite fees

Excluded

- Sleeping bag can be rented for a daily fee of NAD45.00
- Stretcher can be rented for a daily fee of NAD60.00
- Pillow
- Alcoholic beverages, soft drinks & bottled water
- Personal travel insurance compulsory

Day 1: Mount Etjo Safari Campsites, Otjiwarongo



Set on the TransNamib railway in central-north Namibia, near Etosha National Park, Otjiwarongo, meaning 'the place of fat cattle', is an affluent town with a suburban feel and numerous attractions. The town is known for its excellent conservation projects, which include several parks protecting large wild cats, such as the famous Cheetah Conservation Fund, and the Crocodile Ranch, where visitors can view and learn about these fascinating creatures. Hiking, guided nature walks, and safaris are popular activities. The lively, traditional craft market adds appeal. History enthusiasts should make sure to visit the Locomotive No 41 monument, and the culturally significant site of the Battle of Waterberg on the Waterberg Mountain.

Day Itinerary Day 1 - Friday

Route: Windhoek to Mount Etjo Safari Lodge

Distance: 200 km

Collection time: 08h00 - 08h30 from any accommodation within the City of Windhoek

Journey: leaving Windhoek we travel via the town of Okahandja, founded around 1800 by two local groups, the Herero and the Nama it is known as the Garden town of Namibia. South of Otjiwarongo lies Mount Etjo Safari Lodge located in the heart of the Okonjati Game Reserve. Home to over 8000 animals and a impressive variety of bird species the

Okonjati Wildlife Sanctuary is a true Conservation Area, Mount Etjo Safari Lodge is where the most important Declaration towards Namibia's Independence was signed in 1989 (The Mount Etjo Declaration).

Three different dinosaur footprints can be found in the area, believed to date back to the Triassic (Stormberg) age, around 230 Million years ago.

Late afternoon we will join a guided game drive on the property.

Overnight: Mount Etjo Safari Campsites

Located in the Waterberg Region in Namibia, Mount Etjo Safari Campsites offers guests a camping experience in tranquil surroundings. The establishment features lovely secluded campsites overlooking a waterhole. Each site comes equipped with a fireplace, electricity, dish-washing basin, a camping table, complimentary firewood, and a private toilet and shower. Guests can dine at the nearby lodge restaurant or cook meals using the barbecue facilities. Other facilities include a swimming pool and a bar. Activities include lion and cheetah feeding, game drives, rhino tracking, birdwatching, and more.

Activities

Morning	Okahandja	

Okahandja

Located just north of Windhoek, in the central Namibian Otjozondjupa region, the bustling city of Okahandja serves as the main commercial centre of the area, as well as a prominent cultural centre for the local Herero people. The name 'Okahandja', means 'The place where two rivers flow into each other to form one wide one.' These two seasonal rivers are the Okamita and the Okakango. Known as the 'Garden Town of Namibia', Okahandja boasts a rich cultural heritage, numerous historical sites and excellent bird watching in the surrounding areas. Visitors can look forward to a variety of interesting activities including: browsing the colourful arts and crafts market, visiting the nearby Gross Barmen Hot springs for a soak in the rejuvenating thermal waters and enjoying an array of water-sports at the nearby Von Bach Dam.



Basis

Lunch and Dinner

Included

Meals: Breakfast, light lunch and dinner – camping style

Day 2: Onguma Tamboti Campsite, Onguma Game Reserve



Situated east of Etosha, bordering Fisher's Pan, Onguma Game Reserve is one of Namibia's best-kept secrets. The reserve offers visitors the opportunity to experience Africa in all her beauty and diversity. Onguma Game Reserve features over 34000 hectares of protected land scattered with a variety of wildlife including plains game, black rhino, kudu, giraffe, zebra, lion, cheetah, leopard and more than 300 bird species. The seasonal rains attract thousands of migrating birds to the Fisher's Pan wetland area. The neighbouring Etosha National Park is home to a rich array of wildlife, including four of the Big 5. Visitors can enjoy game drives, guided walks and rhino research drives within the private reserve as well as wildlife safaris into Etosha National Park to view abundant game in the largest national park in Namibia.

Day Itinerary Day 2 - Saturday

Route: Mount Etjo to to Onguma Game Reserve (outer border of Etosha National Park)

Distance: 400 km

Journey: we continue northwards via the town of Otjiwarongo, the next stop being the mining town of Tsumeb. We aim to arrive at the private reserve mid-afternoon, set up camp and head off for some game viewing.

Overnight: Onguma Tamboti Campsite View iBrochure

The 15 sites are all nestled in the trees of the Onguma Reserve, and each camper is ensured privacy and space to enjoy the bush. Each campsite has a private ablution facility with spacious shower room, separate toilet and covered washing-up areas with lots of space to unpack and organize. Each unit also has ample plugs to ensure cooler boxes keep cool and cameras get charged.

There is a stunning main area with a restaurant where guests can enjoy a hearty meal while looking out across the waterhole. The supply store stocks essentials and the deep verandas ensure there is shade to relax in.



Basis

Full Board - Dinner, Bed, Breakfast and Lunch

Included

Meals: Breakfast, light lunch and dinner – camping style

Day 3: Etosha Village Campsite, Etosha South



Located just south of the boundary of Etosha National Park in north-western Namibia, Etosha South makes up the southern region of this wild paradise. Ongava Private Game Reserve shares the southern boundary with Etosha National Park and offers an array of luxury lodges overlooking picturesque landscapes dotted with abundant wildlife. The national park can be accessed via the southern entrance at Andersson's Gate. Visitors can catch a glimpse of a variety of wildlife including: lion, giraffe, elephant, white and black rhino, and a multitude of plains game. Popular activities include: game drives, tracking rhinos on foot, guided nature walks, or watching the sunset over the magnificent African landscape.

Day Itinerary Day 3 - Sunday

Route: Through Etosha Onguma to Okaukuejo region (Taleni Etosha)

Journey: Up before dawn, we need to be at the Von Lindequist Gate for sunrise which is when the entrance gates open, one of the best times for game viewing is the cooler morning hours and late afternoon. We make use of today on an extensive game drive in search of black and white rhino, elephants, lion, cheetah and the numerous species of plains game. The drive will give you an overview of the National Park including its birdlife, flora and geology. A stop will be made at Halali, the most central of the resorts. Exit the National Park, it's a short journey to our overnight camping.

Overnight: Etosha Village Campsite View iBrochure

The Etosha Village Camp Site is nestled in the spectacular green and gold Mopani forests surrounding Etosha National Park, and caters for both Groups as well as Individual travellers.

The 2 spacious Group Camp Sites are ideal for larger groups and can accommodate a maximum of 25 – 30 tents. These sites are equipped with Power Outlets, Running Water, Lights, Barbeque area and separate Ladies and Gents Bathroom facilities each featuring toilets, wash basins and showers.

The 4 Individual Camp Sites are also equipped with Power Outlets, Running Water, Lights, Barbeque and a well-kept shared ablution.

Inspiring cuisine can be enjoyed at the Etosha Village Restaurant situated walking distance from the Camp Site. On-site facilities include swimming pools and a bar area with a big-screen television as well as a fully stocked utility and curio shop. Guided excursions to Etosha and sundowner drives can also be booked at reception.



Group Campsite

2 spacious Group Camp Sites are ideal for larger groups. Can accommodate a max of 30 persons. Sites are equipped with Power Outlets, Running Water, Lights, Barbeque area and separate Ladies and Gents Bathroom facilities with showers, toilets & basins.

Activities

Morning	Etosha East
Morning	Etosha Pan

Etosha East

Located in Northwestern Namibia, Etosha East is a protected sanctuary in the eastern part of the world-renowned Etosha National Park, known as one of the most accessible game reserves in Southern Africa. Etosha East boasts vast open plains scattered with semi-arid savannah grasslands dotted with watering holes and secluded bush camps. An impressive 5000-square-kilometre Etosha salt pan makes up a large area of the eastern side of the park and can even be seen from space. This remote area teems with abundant wildlife such as lions, elephants, black rhinos and giraffes, as well as a variety of birdlife featuring flamingos, ostriches, eagles, hornbills, and owls.



Etosha Pan

Aeons ago, Etosha Pan was the bed of a vast lake; today what remains is a glittering, silvery-green salt pan that stretches across roughly 5000 square kilometres. Etosha is protected by the Etosha Pan National Park surrounded by savannah plains and woodlands supporting large herds of elephants. When dry, the pan sustains little life except for the algae that gives it its distinctive colour, and migratory birds that use it as a pit stop, but with heavy rain it becomes a shallow lake where flamingos breed, pelicans wade and feed, and a variety of mammal species come to quench their thirst, including leopards, lions, white rhinos, hunting dogs and antelopes.



Basis

Full Board - Dinner, Bed, Breakfast and Lunch

Included

Meals: Breakfast, light lunch and dinner – camping style

Day 4: Hoada Campsite, Palmwag



Palmwag is a nature reserve idyllically located along a palm-lined tributary of the Uniab River, halfway between Swakopmund and Etosha, providing an ideal base from which to see the sights of the Kunene region or embark on one of the many local hiking trails. Water is scarce in this area, so the river's presence often lures elephants closer to the camps. The reserve is notable for its unusual species of palm tree, the hyphaene petersiana, and for being home to the largest population of southwestern black rhinos in Africa. Animal lovers can also get a peek at leopard, lion, cheetah, mountain zebra, Angolan giraffe, springbok, kudu, and African bush elephant.

Day Itinerary Day 4 - Monday


Route: Taleni Etosha to Hoada campsite

Distance: 275 km

Journey: Todays travels take us to a Himba Village situated on a local cattle farm, a guided tour around an authentic Himba village will not only give you an in depth insight into the life and ways of this traditional tribe but an amazing photographic opportunity as well. A stop to buy supplies before we head off to our campsite, hidden among large grey granite boulders and mopane trees, the sites were designed to minimize the impact on the environment. After a day on the road refresh oneself in the sparkling splash pool and enjoy your sundowners on the natural wooden decks surrounding it.

Overnight: Hoada Campsite View iBrochure

Hidden among large grey granite boulders and Mopani trees, Hoada Campsite offers travellers a serene home in the wilderness of Namibia. Accommodation includes six luxury campsites with ample designated areas for tents or vehicles with rooftop tents, and permanent tents are available for hire. Each campsite boasts its own braai area and kitchen facilities with running water. There are also ablution facilities, with flush toilets, hidden amongst the rocks.



Campsite

Currently, there are seven campsites & 1 group campsite, each with its own well equipped bathroom facilities including showers and toilettes.

The Group campsite can take up to 14 guests and have male & female ablution facilities



Activities

Morning	Omapha Himba Village	

Omapha Himba Village

Omapha Himba Village in Etosha South, Namibia, is home to the indigenous Himba tribe, who are half-nomadic people. The people are famous for maintaining the traditional way of life of their ancestors up to recent times. External influences have not polluted them, and this reflects in the way they dress, cook, trade, interact and live. An array of wildlife can be seen roaming freely close to the village. Guided tours are offered, and guests can look forward to exploring the village in its natural environment.



Basis

Full Board - Dinner, Bed, Breakfast and Lunch

Included

Meals: Breakfast, light lunch and dinner – camping style

Day 5: Madisa Campsite, Twyfelfontein



Set in the Kunene Region of north-western Namibia, Twyfelfontein is a spectacularly scenic area, featuring one of the largest and most important concentrations of rock art in Africa. The name 'Twyfelfontein' translates to 'Fountain of Doubt', which refers to the perennial spring situated in the impressive Huab Valley flanked by the slopes of a sandstone table mountain. It was this spring that attracted Stone Age hunters over six thousand years ago, and it was during this time that the extensive group of rock engravings and paintings were produced. Visitors can look forward to basing

themselves at some wonderfully shady campsites along the Aba-Huab riverbed, while exploring over thirty different sacred ritual sites of the traditional hunter-gatherer communities.

Day Itinerary Day 5 - Tuesday

Route: Hoada campsite to Madisa campsite


Distance: 190 km

Journey: We drive along the Grootberg Pass through Damaraland, an area characterised by its rocky and rugged landscapes of rough, fascinating beauty. A visit to the Damara Living Museum before we view the rock engravings and rock paintings at Twyfelfontein, a UNESCO World Heritage Site before setting up camp for the night.

Overnight: Madisa Campsite

Madisa offers 9 private camp sites all with their own ablution facilities. These sites are spacious and are situated on the river bed with a low stone wall around. Each site has a braai area which doubles up as a donkey geyser for hot water. It's a lovely atmosphere to kick back relax around a fire and listen to the nocturnal sounds of the bush. Madisa is also a fantastic place for star gazing, the nights are brilliantly clear. Each site has lights which are powered by generator (hopefully soon by Solar Power).

The generator runs in the evening from sundown till 9pm. We also offer 5 overland sites which are large and each have a circle braai area with seating, a wash up basin and water supply. The ablution block is a communal one with nice clean showers and toilets. The swimming pool and bar area are tucked away at the foot of the spectacular granite koppie providing a great setting. We have also built the elephants a drinking trough which can be viewed from on top of the koppie.



Activities

Afternoon	Twyfelfontein
Afternoon	Damara Living Museum

Twyfelfontein

Set in the Kunene Region of north-western Namibia, Twyfelfontein is a spectacularly scenic area, featuring one of the largest and most important concentrations of rock art in Africa. The name 'Twyfelfontein' translates to 'Fountain of Doubt', which refers to the perennial spring situated in the impressive Huab Valley flanked by the slopes of a sandstone table mountain. It was this spring that attracted Stone Age hunters over six thousand years ago, and it was during this time that the extensive group of rock engravings and paintings were produced. Visitors can look forward to basing

themselves at some wonderfully shady campsites along the Aba-Huab riverbed, while exploring over thirty different sacred ritual sites of the traditional hunter-gatherer communities.



Damara Living Museum

Observe and experience the traditional Damara way of life right in the heart of their traditional homelands. A unique opportunity to see a way of life that is slowly dying out.

Open daily.



Basis

Full Board - Dinner, Bed, Breakfast and Lunch

Included

Meals: Breakfast, light lunch and dinner – camping style

Day 6: Prost Hotel Swakopmund, Swakopmund



Set along Namibia's spectacularly scenic coast, the seaside town of Swakopmund is known for its wide-open avenues, colonial architecture, and its surrounding otherworldly desert terrain. Founded in 1892 as the main harbour for German South-West Africa, Swakopmund is often described as being more German than Germany. Now a seaside resort town, Swakopmund is the capital of the Skeleton Coast tourism area and has plenty to keep visitors happy. The quirky mix of German and Namibian influences, adventure options, laid-back atmosphere and cool sea breeze make it a very popular Namibian destination. Visitors can look forward to a number of exciting activities including: quad biking, horse riding, paragliding, fishing, sightseeing and fascinating desert tours.

Day Itinerary Day 6 - Wednesday

Route: Twyfelfontein to Swakopmund

Distance: 385 km

Journey: Destination = Swakopmund. Today we continue our travels through southern Damaraland, passing the Brandberg Mountain to arrive at the old mining town of Uis before heading off across the gravel plains to reach the Atlantic Ocean and the Skeleton Coast. Here we travel north to Cape Cross Seal Reserve, home to between eighty and one hundred thousand Fur seals, endemic to southern Africa they are commonly known as "eared seals". Arrival in the coastal town of Swakopmund will be mid-afternoon.

Overnight: Prost Hotel Swakopmund

Prost Hotel is situated in the heart of Swakopmund, giving access to the town's various and excellent restaurants. The hotel offers 28 en-suit rooms, ranging from luxury, family to standard rooms. All rooms are equipped with 43" flat screen TV, DSTV decoder, electronic laptop safe, tea/coffee station, telephone and hair dryer. Facilities include complimentary Wi-Fi, buffet breakfast, secure parking, secure parking, 24 hour reception, conference & events facility and same day laundry service.




Activities

Afternoon	Cape Cross Seal Colony

Cape Cross Seal Colony

This colony of Cape Fur Seals is one of the largest in the world, home to approximately 80 000 to 100 000 of these so-called 'seals', which are in fact a species of sea lion. Day trips to the colony are offered and the seals can be viewed from a walkway at a distance of roughly 200 metres.



Basis

Bed, Breakfast and Lunch

Included

Meals: Breakfast, light lunch – camping style.

Excluded

Dinner for guests own account.

Day 7: Prost Hotel Swakopmund, Swakopmund



As previously described

Day Itinerary Day 7 - Thursday

Swakopmund is the adventure center of Namibia with activities offered in and around the town itself or in neighbouring Walvis Bay (30km away). A few examples: marine cruise, Sandwich Harbour excursion, kayaking in Walvis Bay—Living Desert Tour, Township tour, dune boarding, quad biking — any of these tours can be pre-booked, please do ask for more information as needed. Accommodation tonight is included within the tour costs.

Overnight: Prost Hotel Swakopmund

Prost Hotel is situated in the heart of Swakopmund, giving access to the town's various and excellent restaurants. The hotel offers 28 en-suit rooms, ranging from luxury, family to standard rooms. All rooms are equipped with 43" flat screen TV, DSTV decoder, electronic laptop safe, tea/coffee station, telephone and hair dryer. Facilities include complimentary Wi-Fi, buffet breakfast, secure parking, secure parking, 24 hour reception, conference & events facility and same day laundry service.



Basis

Bed and Breakfast

Included

Meals: Breakfast

Excluded

Lunch and dinner are for clients own account

Day 8: Sesriem Oshana Campsite, Sesriem



As there is no accommodation at Sossusvlei, visitors to this desert wilderness are likely to end up staying at Sesriem, 65 kilometres away, where camps and lodges serve as a base from which to explore the dunes. Sesriem Canyon, a deep chasm carved through the rocks by water, is a striking natural feature of the area that is best explored on foot. Stony walls rise up sharply on both sides of the canyon, while birds roost in its crags and lizards dart along the ledges. The canyon's name was coined when early settlers used it as a water source, using six lengths of leather ('ses riem – six thongs) tied together to lower buckets into the water at the base of canyon.)

Day Itinerary Day 8 - Friday

Route: Swakopmund to Namib Naukluft Park

Distance: 345 km

Collection time: 08h00 – 08h30 from any accommodation within the town of Swakopmund

Journey: we leave Swakopmund to the harbour town of Walvis Bay before heading south travelling across the gravel plains of the Namib Desert, endless horizons. The surrounds of the Kuiseb and Gaub Canyon provide good geological phenomenon, in addition we may see the elusive Mountain Zebra. After crossing the Tropic of Capricorn head on to the settlement of Solitaire. Our aim is to arrive at our campsite mid to late afternoon. Set up camp and visit Elim dune – a great place for sundowners with the dunes behind us and the Naukluft Mountains in the distance.

Overnight: Sesriem Oshana Campsite

Sesriem offers ten (10) self-catering camping facilities with each campsite having its own private toilet and shower, washup kitchenette with hot and cold water and 220V electricity. Campers have full access to the shop, bar, restaurant and swimming pool at Sesriem (NWR).





Activities

Afternoon	Elim Dune		

Elim Dune

Just five kilometres from the camp at Sesriem, Elim Dune is best viewed at sunset, when the colours deepen, intensifying the contrast between the red dunes and the purple-blue Naukluft Mountains on the opposite horizon. Elim Dune is roughly 100 metres in height and the climb to its zenith takes under an hour.

Basis

Full Board - Dinner, Bed, Breakfast and Lunch

Included

Meals: Breakfast, light Lunch and dinner – camping style

Day 9: Sesriem Oshana Campsite, Sesriem

Day Itinerary Day 9 - Saturday

Route: Sesriem – Sossusvlei - Sesriem

Journey: We'll need to be on the move an hour before dawn as we make our way through a dry riverbed and across the gravel plains towards the Namib Dunes. We'll stop at Dune 45 before making our way to Sossusvlei with age old sands said to be around five million years old. Dead Vlei with its white pan and contrasting black scorched trees is also on our visit list. Whilst this region appears to be lifeless there are a variety of animal species that have adapted to these conditions and if we're lucky may see Oryx antelope, ostrich, springbok and don't forget about the birdlife and reptiles that inhabit the area. Return to our campsite for lunch, late afternoon visit to the Sesriem Canyon where the ephemeral Tsauchab River has shaped the area over millions of years.

Activities

|--|

Morning	Sossusvlei
Morning	Dead Vlei
Afternoon	Sesriem Canyon

Dune 45

Named for its location 45 kilometres past the town of Sesriem, Dune 45 is renowned for its elegant shape, which – along with its position close to the road – have earned it the distinction of 'most photographed dune in the world'. If you're not keen for the strenuous hike to the top of Big Daddy, Dune 45 is a more forgiving alternative, standing at only 80 metres and featuring a much gentler gradient.



Sossusvlei

Located in the scenic Namib-Naukluft National Park, Sossusvlei is where you will find the iconic red sand dunes of the Namib. The clear blue skies contrast with the giant red dunes to make this one of the most scenic natural wonders of Africa and a photographer's heaven. This awe-inspiring destination is possibly Namibia's premier attraction, with its unique dunes rising to almost 400 metres - making them some of the highest in the world. These iconic dunes come alive in morning and evening light and draw photography enthusiasts from around the globe. Sossusvlei is home to a variety of desert wildlife including oryx, springbok, ostrich and a variety of reptiles. Visitors can climb 'Big Daddy', one of Sossusvlei's tallest dunes; explore Deadvlei, a white, salt, claypan dotted with ancient trees; or for the more extravagant, scenic flights and hot air ballooning are on offer, followed by a once-in-a-lifetime champagne breakfast amidst these majestic dunes.



Dead Vlei

This ancient clay pan was once an oasis, studded with acacias and fed by a river that suddenly changed course, leaving the earth to dry up along with the trees it previously supported. So dry were the climatic conditions that the trees never

decomposed – instead they were entirely leached of moisture so that today, 900 years later, they remain as desiccated, blackened sentinels dotting the pan's cracked surface. Surrounded by the red-pink dunes of the Namibia Desert, they create a surreal spectacle that is a photographer's dream.



Sesriem Canyon

Sesriem Canyon, a deep chasm carved through the rocks by water, is a striking natural feature of the area that is best explored on foot. Stony walls rise up sharply on both sides of the canyon, while birds roost in its crags and lizards dart along the ledges. The canyon's name was coined when early settlers used it as a water source, using six lengths of leather ('ses riem – six thongs) tied together to lower buckets into the water at the base of canyon.



Basis

Full Board - Dinner, Bed, Breakfast and Lunch

Included

Meals: Breakfast, light lunch and dinner – camping style

Day 10: End of Itinerary

Day Itinerary Day 10 - Sunday

Route: Sesriem to Windhoek

Distance: 335 km

Arrival in Windhoek: Between 15h00 – 17h00

Journey: Our route today takes us back towards Solitaire from where we travel to the town of Rehoboth, an area of natural hot water springs, before arriving back into the city of Windhoek, this will be late afternoon, please do not book any outbound flights for this afternoon.

Activities

Rehoboth

Rehoboth

Located in Hardap, Namibia, about 90 kilometres south of Windhoek, Rehoboth is surrounded by camel thorn, sweet-thorn and candle-pod acacia and dotted with several natural hot springs. The area is known not only for its striking natural beauty but also its rich heritage - the ancient Baster community, who came across the river to settle here in 1870, have a long and interesting history. Plant lovers will be interested to find that some of the Acacia Trees here date back around 2000 years. History enthusiasts will delight in the interesting town museum. Rehoboth makes for a convenient base for reaching popular destinations such as the Fish River Canyon, Sossussvlei, and Hardap Dam.

Basis

Bed and Breakfast

Included

Meals: Breakfast and light lunch – camping style

Terms and Conditions

C Africa Safari & Tours Terms and Conditions

- The traveller/agent is responsible for obtaining any necessary visas, travel permits and Travel Insurance.
- The traveller/agent is responsible for determining what, if any, vaccinations, health or safety precautions are necessary or recom-mended.
- The traveller/agent is responsible to have a 7-days negative PCR Test (from swab until arrival) indicating that the traveller is COVID 19 NEGATIVE upon arrival. Must be in English and on paper Proof of Vaccination will be an advantage. Please note that airlines and your country of origin may have different requirements, it is the travellers responsibility to ensure they are aware of their re-entry requirements.
- All quotations and confirmations are based upon the information provided at the time of confirmation. It is incumbent upon the traveller/agent to ensure all details are correct. C Africa Safaris & Tours will accept no responsibility for any omissions once the traveller/agent has agreed to the final confirmation.
- We reserve the right to amend/increase the cost should there be an increase in fares, taxes, fuel surcharges, security taxes or any other unforeseen increases even following confirmation.

We further reserve the right to amend/change the itinerary owing to circumstances beyond our control and to ensure the continued enjoyment of the travel program/itinerary.

Payment Policy: A non-refundable deposit of 25% of the full package/services quoted becomes due and payable upon confirmation of any reservation. Deposits can however be re-allocated only once, within a period of 12 months of the

original Travel Date, subject to written notice given 61+ Days prior to arrival date. Applicable price of new journey applies.

- Final balances become payable on receipt of the official Invoice and must be reflecting in C Africa Safaris & Tours Account no later than 45 days prior to arrival, failing which, the 25% Deposit will be retained and Services booked will be terminated.
- Where reservations are made within 30 Days of date of arrival, full payment is due within 24 hours of confirmation.
- All bank charges arising from the money transfer must be borne by the remitter.

Cancellation Policy:

- < 60 45 Days prior to arrival date: The full Deposit Payment will be retained
- 44 31 Days prior to arrival date: 15 % cancellation fee of the remaining balance
- 30 15 Days prior to arrival date: 35 % cancellation fee of the remaining balance
- 14 08 Days prior to arrival date: 50 % cancellation fee of the remaining balance
- 07 01Days prior to arrival date: 75 % cancellation fee of the remaining balance
- No shows: 90 % cancellation fee of the remaining balance.

Please note that all amendments and cancellations have to be received AND RECONFIRMED in writing by C Africa Safaris & Tours. Our cancellation conditions will be strictly enforced in accordance with our standard terms and conditions.

Guests can change or cancel the booking up to 60 days prior to departure in the event of a COVID-19-related reason. (Medical Documents required) For some accommodation/activity's bookings, exclusions and penalties may apply. Guests who cancel but submit a rebooking will receive a credit toward future travel valid only for a period of 12 Months, after which the Credit will be forfeited. Applicable price of new journey applies. Guest is responsible for insurance and other related costs. All other standard terms and conditions apply to the booking.

Child Policy: All children under age 18 must be accompanied by an adult. Note that some accommodations require that children below a certain age share a room with an adult and that not more than 2 Children to share a room.

All minors travelling through Namibia, Botswana and/or South Africa borders will be required to produce certified copies of unabridged birth certificates and valid passports. In the event that one parent is not travelling with the child, the other parent's affidavit consenting to such travel should be availed. However, an affidavit will not be required if the father's name does not appear on the child's birth certificate.

Guests travelling with children who are not related are recommended to carry documentation which provides evidence they have permission to travel with the child. CAST cannot be held responsible should the guest, child or any member of the travelling party be denied entry to a country due to non-compliance with a country's requirements. If guest, child or any member is denied entry to Namibia/Botswana etc., the standard Cancelation Policy applies.

Force Majeure Policy: Force majeure means unusual and unforeseeable circumstances beyond the control of this company or the control of our suppliers, the consequence of which neither CAST nor its suppliers, could avoid even with all due care, including, but not limited to, war or threat of war; riot; civil strife; terrorist activity (actual or threatened); industrial dispute; technical problems with transport, machinery or equipment; outages or power failures; natural or nuclear disaster; fire, flood, drought or adverse weather conditions; pandemics, epidemics or outbreaks of illness.

In the event of a cancellation or material alteration to the journey as a result of the circumstances as described in this section, CAST may in its sole discretion:

• Offer the guest(s) alternative travel arrangements or products of comparable standard as may be appropriate in the circumstances. CAST will provide a travel credit (within a period of 12 months) to the guest equal to the value of the trip less any sums CAST is not able to recover from any supplier.

CAST cannot assume responsibility for any other travel related costs like insurance, visas and other travel arrangements, etc.

Important Notes: Where supplier terms vary, we reserve the right to amend our cancellation and payments policy. This will be notified to you upon confirmation.

- In the event that payments are not received by C Africa Safaris & Tours on the due date, we reserve the right to cancel the booking in full and apply our cancellation policy in accordance with the above.
- Dietary requirements can only be accommodated if communicated at booking stage.
- All outdoor excursions & tourist attractions and flights are weather permitting.
- Rates are subject to change due to NAD & ZAR currency fluctuation.
- All services are strictly subject to availability at the time of booking.
- General check-in time at Establishments is 14h00 whilst check-out time is 11h00.
- Should clients need to carry medication, they should ensure that they have a doctor's letter to prove that the drugs are medically necessary and for the personal use of the client.
- Hotel grading's listed is based on grading allocation by the Namibian Tourism authorities and do not reflect the same standards as Europe.
- The accommodation is subject to availability at date of booking. We reserve the right to use alternative accommodation of similar or higher standard.
- Smoking is not permitted on board the touring vehicle. Comfort stops are included en route.

COVID INFORMATION: Guest must sign an acknowledgement attesting to their fitness to travel and agreeing to comply with all health protocols as directed by CAST staff during their journey. Guest may not travel if they have tested positive for COVID-19, 14 days prior to departure; standard cancellation terms will apply. Guest must maintain adequate physical distancing and frequently wash or sanitize hands during their journey. Masks are required in vehicles (each guest needs to provide their own masks), indoor spaces, and any outdoor spaces where physical distancing is not possible and in accordance with local regulations. Noncompliance with these measures will result in not being able to continue on the journey. Guest voluntarily accepts all risks and related expenses in the event that they or any member of their travelling party require testing, quarantine or become infected with COVID-19.

© C AFRICA SAFARIS & TOURS

The thoughts and ideas suggested in any of our itineraries are intellectual property of C AFRICA SAFARIS & TOURS CC and are subject to the applicable copy right laws. The whole or partial duplication as well as any forwarding to third parties without prior consent of C AFRICA SAFARIS & TOURS CC is not allowed.